# 2021 APPORTIONMENT PLAN & ATTACHMENTS

The 2021 Houghton County Apportionment Committee adopted the attached five (5) Commissioner Resolution Adopting the 2021 Apportionment Plan and the approved map on October 7, 2021. Also included is a breakdown of the Commissioners and their Districts, and a breakdown of the population per city and township for each Commissioner and their Districts.

#### HOUGHTON COUNTY APPORTIONMENT COMMISSION RESULTION ADOPTING APPORTIONMENT PLAN

We, the Houghton County Apportionment Commission, do hereby resolve that the attached pages which includes a map of the districts, the district populations and written descriptions of the commissioner district boundaries be adopted as the statutory apportionment plan.

DATE ADOPTED: October 7, 2021	
Brittany Bulleit	
Houghton County Prosecuting Attorney	
Des a. mattels	
Lisa Mattila, Chairperson	
Houghton County Treasurer	
Tenniter Kelley	
Jenniter Kelly	
Houghton County Clerk	
William J. Keith	
William Keith	
Houghton County Democratic Party Chair	
Des Holeamh	
Dan Holcomb	
Houghton County Republic Party Chair	
STATE OF MICHIGAN COUNTY OF HOUGHTON	
Library Company of Development de basely, and the state of	f
I, Jennifer Kelly, Clerk of the County of Houghton, do hereby certify that the and correct copy of the Resolution Adopting the Apportionment Plan filed with m	
October 7, 202   at 5:30 p.m. by the Houghton County Ap	
Commission.	
Date: 10/12/21 Jennifer Kel	lly
Jennifer Kelly, Houghton County (	Clepk

#### **COUNTY OF HOUGHTON**

## Five District Reapportionment Plan October 2021

In accordance with the State of Michigan guidelines for apportionment, the County of Houghton Five District Plan meets the following:

All districts shall be single-member districts and as nearly of equal population as is practicable. The County of Houghton Five District Plan has a population between the largest and smallest district of a 10% Variation.

#### All district shall be contiguous.

The County of Houghton Five District Plan has contiguous entities, with the exceptions of District 3 and District 1. Adams Township, the City of Hancock and a portion of the City of Houghton are separated by a natural boundary of the Portage Lake Shipping Canal. In District 1, all the townships are contiguous, however, due to historical precedent a part of Quincy Township is detached.

All districts shall be as compact and of as nearly square shape as is practicable, depending on the geography of the county area involved.

The County of Houghton Five District Plan meets this requirement within the limitations of the geography of the County of Houghton.

No township or part thereof shall be combined with any city or part thereof for a single district, unless such combination is needed to meet the population standard.

The County of Houghton Five District Plan meets this requirement with the exception of District 3, where the City of Hancock and a portion of City of Houghton and Adams Township were combined in order to meet population standards and maintain a limited district population variation.

Townships, villages, cities or precincts shall be divided only if necessary to meet the population standard.

The County of Houghton Five District Plan meets this requirement with the exception that it divides the City of Houghton down to the precinct level in order to meet the population standard.

Residents of state institutions who cannot by law register in the county as electors shall be excluded from any consideration of representation.

The County of Houghton Five District Plan does not have any state institutions in use within the County of Houghton.

Districts shall not be drawn to effect partisan political advantage.

The County of Houghton Five District Plan does not effect any partisan political advantage.

#### **COUNTY OF HOUGHTON** APPORTIONMENT BOARD **OCTOBER 7, 2021**

#### **Current Districts:**

#### Current Commissioner

District 1

Calumet Township

Tom Tikkanen

Hancock Township

Quincy Township

District 2

Franklin Township

Albert Koskela

Osceola Township Schoolcraft Township Torch Lake Township

District 3

Adams Township

Glenn Anderson

Hancock City

A portion of the City of Houghton

District 4

Houghton City

Gretchen Janssen

Excludes a portion of the City of Houghton

District 5

Chassell Township

Roy Britz

Duncan Township Elm River Township Laird Township Portage Township Stanton Township

# HOUGHTON COUNTY APPORTIONMENT OF BOARD OF COMMISSIONER DISTRICTS ADOPTED: OCTOBER 7, 2021 HOUGHTON COUNTY APPORTIONMENT COMMISSION

DISTRICT 1	Calumet Township Hancock Township Quincy Township	6,263 500 375
DISTRICT 2	Franklin Township Osceola Township Schoolcraft Township Torch Lake Township	1,507 1,822 1,992 1,893
DISTRICT 3	Adams Township Hancock City Portion of City of Houghton	2,540 4,501 851
DISTRICT 4	Portion of City of Houghton	7,535
DISTRICT 5	Chassell Township Duncan Township Elm River Township Laird Township Portage Township Stanton Township	1,878 234 204 487 3,189 1,590

Total population: 37,361 Population Variance: 10%

#### Filed by:

Jennifer Kelly, Houghton County Clerk Houghton County, Michigan October 8, 2021

District 5

District 3

District 1

HOCO-3Lisa

#### Section 1 - District Descriptions

#### **District 1**

Calumet Charter Township

Hancock Township

**Quincy Township** 

#### District 2

Franklin Township

Osceola Township

Schoolcraft Township

Torch Lake Township

#### **District 3**

Adams Township

City of Hancock

City of Houghton (part) / VTD(s): Houghton 1 (part)

#### **District 4**

City of Houghton (part) / VTD(s): Houghton 1 (part), Houghton 2

#### **District 5**

Chassell Township

**Duncan Township** 

Elm River Township

Laird Township

Portage Charter Township

Stanton Township

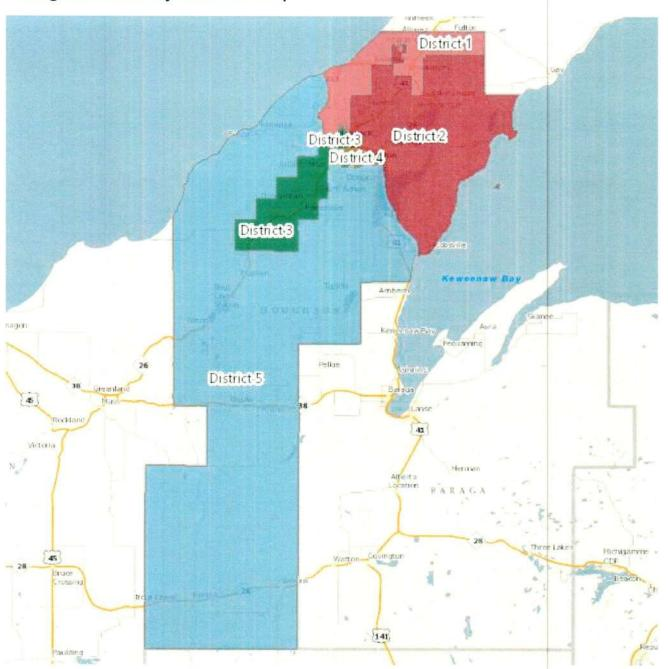
## Section 2 - Data and Demographics

#### **Population**

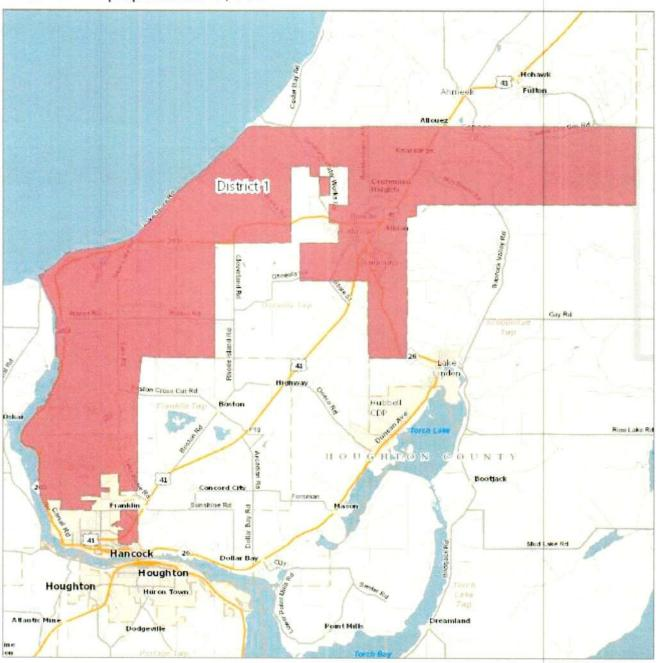
District Name	Total Population	Target Population	Variance	Variance %	Compactness Polsby Popper	Compactness Schwartzberg
District 1	7,146	7,472	-326	-4.366	0.125	0.353
District 2	7,206	7,472	-266	-3.563	0.313	0.560
District 3	7,892	7,472	420	5.618	0.178	0.422
District 4	7,535	7,472	63	0.840	0.145	0.380
District 5	7,582	7,472	110	1.469	0.215	0.463

## Section 3 - Maps

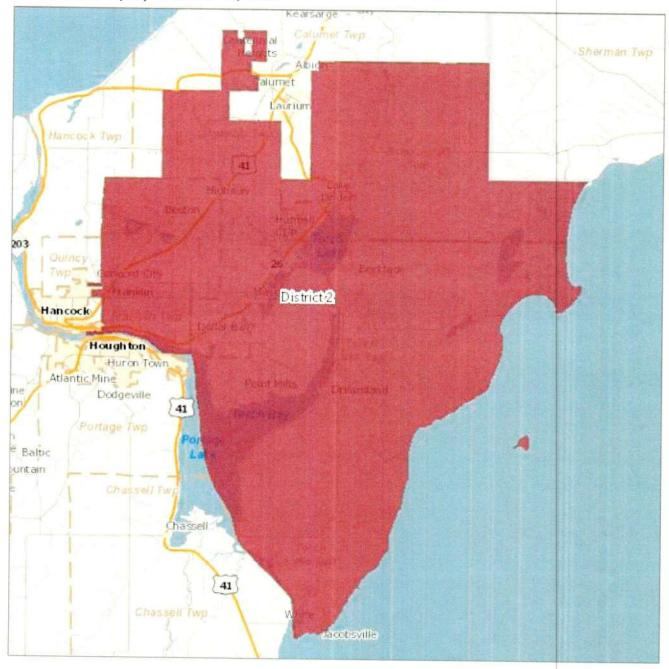
## Houghton County District Map



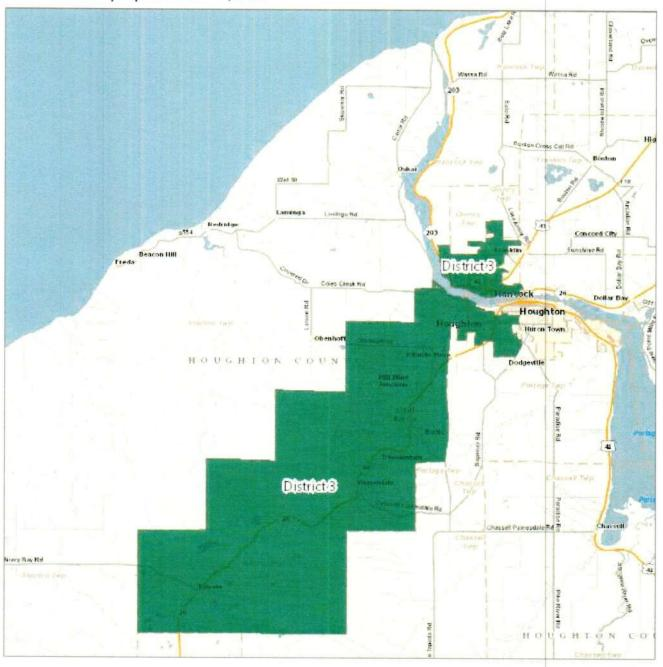
District 1 - population 7,146



District 2 - population 7,206



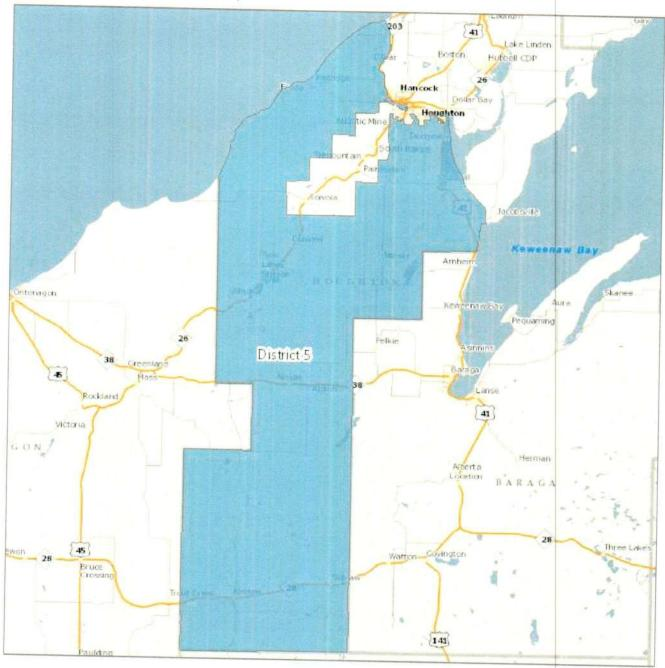
District 3 - population 7,892



District 4 - population 7,535



District 5 - population 7,582



Total population all districts: 37,361

